Lesson Plan


Title: Indiana Counties: Past and Present Date(s):


IN Academic Standards:

- 4.3.3 Locate Indiana on a map as one of the 50 United States. Identify and describe the location of the state capital, major cities, and rivers in Indiana
- 4.3.12 Create maps of Indiana at different times in history showing regions and major physical and cultural features; give examples of how people in Indiana have modified their environment over time

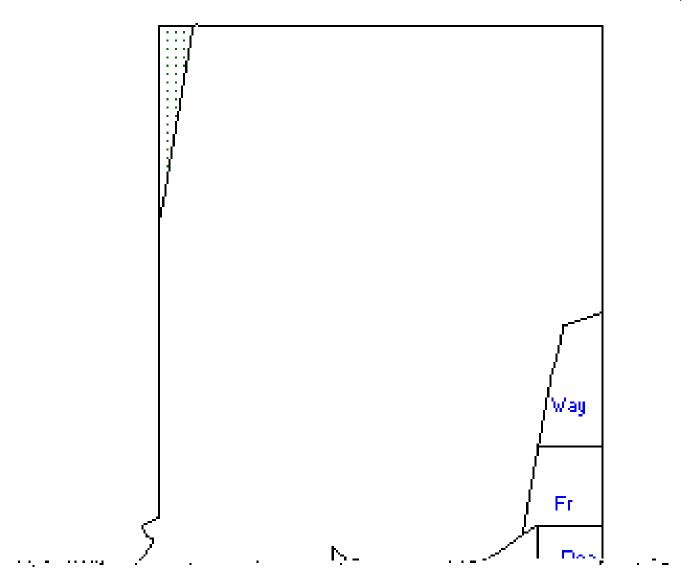
Materials/Resources: colored pencils, crayons, or markers; pencil; map of current Indiana counties (attached); map of Indiana counties in 1814 (attached); map of Indiana major roads and cities; map of Indiana major rivers

Objectives/Learning Targets:





New Harmony



Counties

